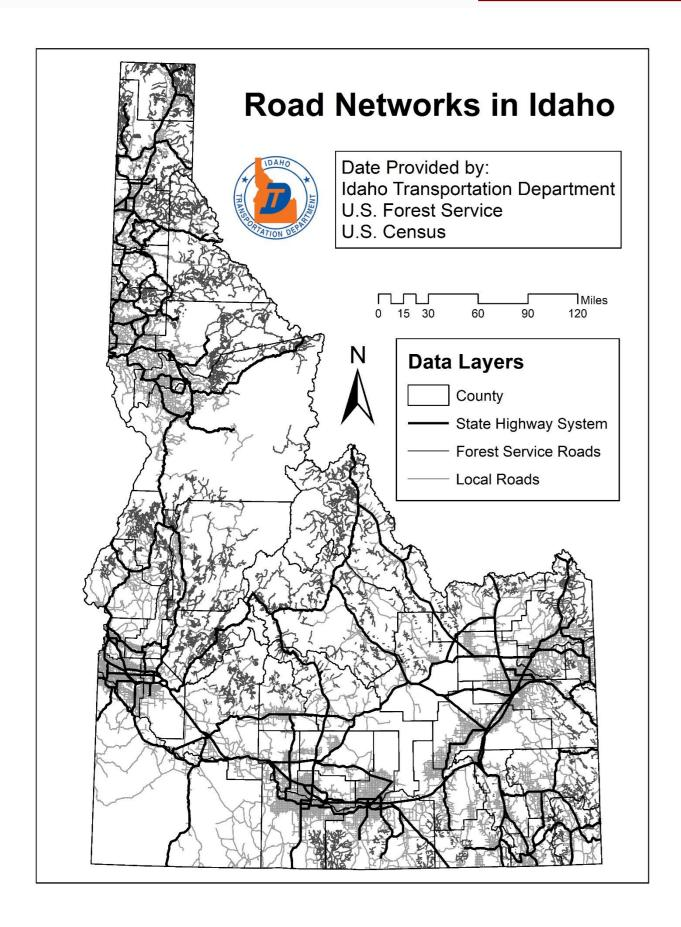
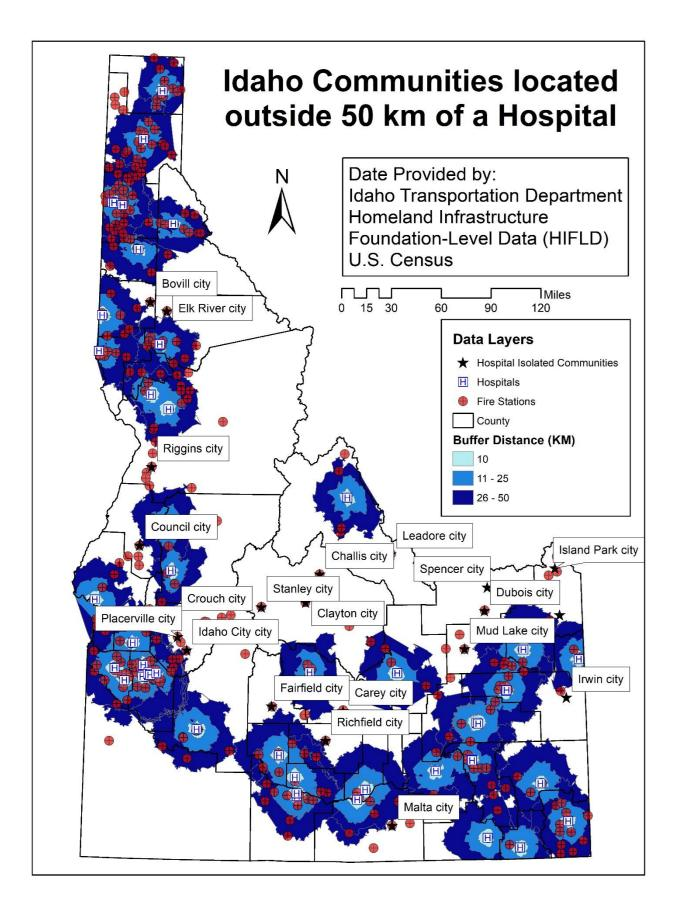


Skye Swoboda-Colberg, GIS Analyst

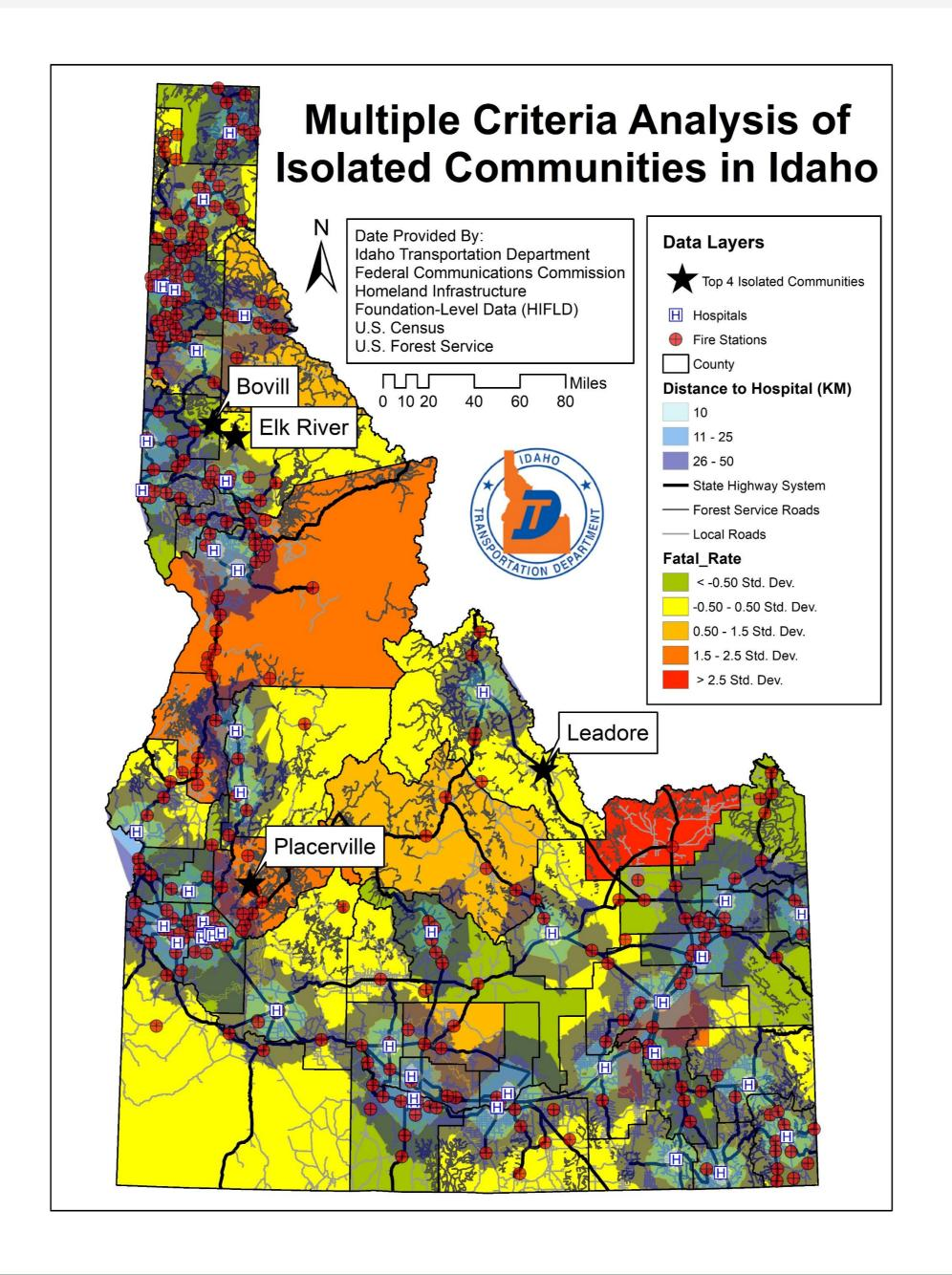
GIS: A framework for identifying Isolated Communities in a Transportation Context National Institute for Advanced Transportation Technology (NIATT), University of Idaho, Moscow, Idaho





Placerville, ID is the only community that meets all the criteria.

Geographic Information Systems are used to store, explore, manipulate, analyze, visualize and present a wide variety of spatial data.



How many communities in Idaho... 1. Are located more than 50 kilometers from a hospital? **21** 2. Lack 25 Mb/s Wired Broadband Internet? **13** 3. Also have a vehicle fatality rate \geq 1.5 Standard Deviations?





f you have a right to get there, you have a right to get there safe

